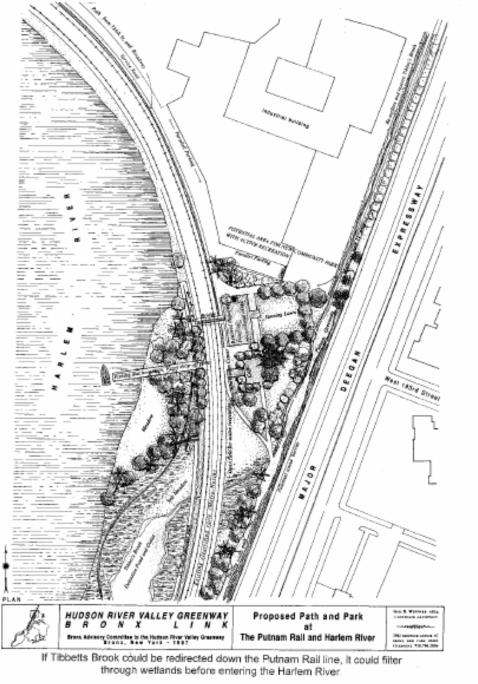
NY-NJ Harbor Estuary Program Public Access Working Group At the Hudson River Foundation, 17 Battery Place, Rm 915

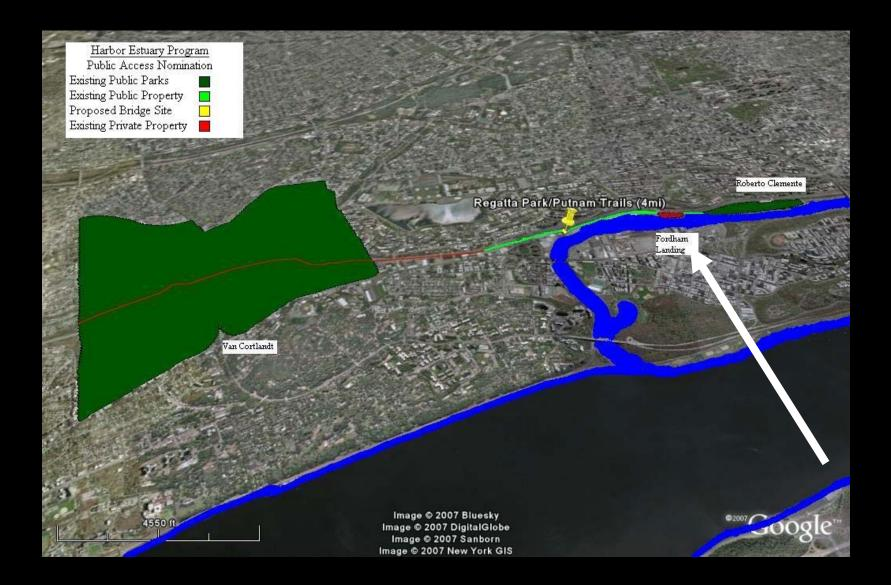
### Presentation for a New Public Access site nomination: Harlem River site - south of the University Heights Bridge, Borough of the Bronx




Dart Westphal, Co-chair Water Committee Bronx Council for Environmental Quality

Friday, December 14, 2007 11.30am - 2.00pm







Brownfied Opportunity Area Pre-Nomination Study prepared for the Bronx Council for Environmental Quality, the New York State Department of State and the New York State Department of Environmental Conservation with state funds provided through the Brownfield Opportunity Areas Program.

February 2007

### http://www.bceq.net/harlemriverdoc ument

#### http://www.bceq.net/files/HarlemRiv erBOA031507.pdf



# Vital regional transportation role

# •Passenger and freight rail

### •Major truck routes

### CSO's and truck routes



http://www.hydroqual.com/Projects/Itcp/all/NYC\_CSO\_truckroutes.pdf

### **Community Participation**







- ·GREENWAYS/ OPEN Highbridge
- · RESTORATION OF NATURAL SHORELINE
- · KAYAK / CANDE LAUNCH
- ·FERRIES / WATER TAXI
- · ACLESS
- WETLANDS / CLEAN SOL & WATER • CSO ABAKE MENT

- · BUY Tobernade parcels @ DEPOS PLACE
- ·IMPROVE BUS ROUTES/PUBLIC TRANSPORTATION TO H20
- · EMANDRAM ENVIRONMENTAL ED.
- · SMALL BUSINESS INCUBATION











### A Changing Park Vision

### 30 years ago

Now

- Linked esplanades connected to overlooks on the upland
- Expansion of Roberto Clemente

- A greenway along the river's edge
- Harlem River Park



Use four train stations to bring people to waterfront (Spuyten Duyvil, Marble Hill, University Heights and Morris Heights).

#### Greenroof the railroad.



# Encourage amenities that will draw a critical mass of people from the upland to the neighborhood.



Fordham Landing – largest parcel (3 acres), at one of few access points

### **Recommended Improvements**

It is recommended that the private properties be acquired for public use if their owners agree, that easements be placed on public land, that a bridge be put over the Metro North tracks currently in use, and that a mixed-use pedestrian and bike path be laid out along the entire length of the site. The proposed site, when assembled, will provide active recreational opportunities like those currently available in Roberto Clemente State Park and provide a greenway for walking and biking from the aforesaid, through Van Cortlandt Park, all the way to the Westchester County border.